

SINERGI KAWULA MUDA Page No: 56-63

# Utilization of Meso-scale Weather Models in Urban Development Policy and Planning: A Review

Philia Christi Latue <sup>1</sup> , Susan E Manakane <sup>2</sup> , Heinrich Rakuasa <sup>3</sup>
<sup>12</sup> Universitas Pattimura, Indonesia
<sup>3</sup> Universitas Indonesia, Indonesia

Correspondent: philialatue04@gmail.com1

Received: May 2, 2023Accepted: August 16, 2023Published: August 31, 2023	<b>ABSTRACT:</b> The policy in dividing the KBI and KTI regions is intended to avoid development imbalances that occur in Indonesia. Development in Eastern Indonesia is considered disproportionate and only focused on the Western Region. But now the priority of regional development will be focused on Eastern Indonesia. As a large city in North Sulawesi that is included in Eastern Indonesia,
Citation: Latue, P, C., Manakane, S, E., Rakuasa, H. (2023). Utilization of Meso-scale Weather Models in Urban Development Policy and Planning: A Review. Sinergi International Journal of Economics, 1(2), 56- 63.	Manado has a strategic location as an investment gateway to economic growth in Eastern Indonesia, this is the background for the development plan of Mapanget sub-district which is included in the Manado City area to become a new city center. This research aims to assess the feasibility of the Mapanget area as the object of this strategic project. The method used was a literature study in combination with the availability of secondary data obtained from research, records and provisions related to the analysis of new city development. Based on the results of the various elements of new city development such as residential areas, health and education facilities, trade, services and industry, and population accessibility have experienced large growth in the period (2007-2019) or in the last twelve years. In terms of development planning, there are also complete guidelines that are based on an in-depth study of various aspects, so it can be concluded that Mapanget Sub-district is strategic enough for the development of a New City in Eastern Indonesia.
	<b>Keywords:</b> Urban, Regional Planning, Climate Change, Weather Model, WRF
	This is an open access article under the CC-BY 4.0 license

# INTRODUCTION

Development planning in urban areas should ideally consider weather and climate factors. In the past, climate change was only seen as an impact or side effect of development, but now climate change must take a role in determining policies and development planning in urban areas. This is not without reason, the development that occurs in big cities affects weather and climate conditions exponentially (Colavitti & Serra, 2021; Granberg et al., 2019; Mell, 2020). Meanwhile, the impact of climate change itself is most felt by people living in urban areas (Darmanto et al., 2019; Rakuasa et al., 2023). Urban problems that can arise due to climate change include: flooding (KC et al., 2021; Rakuasa & Pertuack, 2023), sea level rise (Irawan et al., 2021), increased air temperature, decreased water quality (Luo et al., 2019), deteriorating air quality (Kim et al., 2021)

and various health problems (Latue & Rakuasa, 2023). To overcome this, the government must try to implement concrete actions.

Over the past few years, environmental issues have been at the top of the policy agenda in both developed and developing countries. The Government of Indonesia has recently launched the first 'green' National Medium-Term Development Plan (RPJMN 2020-2024) that includes Low Carbon Development and Climate Resilience as one of the National Priorities. This is a result of the review of the National Action Plan - Climate Change Adaptation (RAN-API) in the 2015-2019 RPJMN. Previously, the Government of Indonesia had issued Presidential Decree No. 61/2011 on the National Action Plan for Reducing Greenhouse Gas Emissions (RAN-GRK). The RAN-GRK target is to reduce GHG emissions below the baseline in 2020 by 29%, and the target in 2030 is 41%.

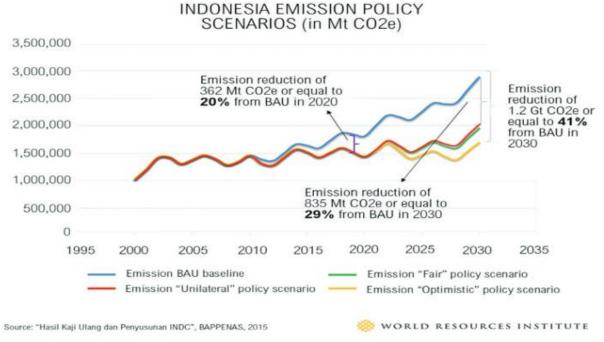


Figure 1. RAN-GRK emission reduction scenarios Source: (Legionosuko et al., 2019)

However, the emission reduction strategy through the RAN-GRK still focuses on reducing emissions from forest fires (Table 1). In fact, urban areas contribute 89% of CO2 gas emissions through transportation. For this reason, it is necessary to organize and manage urban areas by considering climate change scenarios. So that the achievement of GHG emission reduction targets as an effort to mitigate and adapt to disasters due to climate change can be achieved immediately.

	Table I. GKK Eli	ission Reduction Target	ber Sector
Sector	Emission	Action Plan	
	Reduction		Implementing
	Plan (Giga		<b>Ministries/Institutions</b>
Ton Co2e)			
	26% 41%		

# 

Forestry &	0,7672	1,039	Control of forest & land fires;	Ministry of Forestry,
Peatland			Management of water	Ministry of
			networks & soil systems;	Environment, Ministry
			Forest & land rehabilitation,	of Public Works,
			HTI, HR; Eradication of	Ministry of Agriculture
			illegal logging; Prevention of	
			deforestation; Community	
			empowerment	
Agriculture 0,008	0,011	Low-emission rice variety	Ministry of Agriculture,	
			instruction, irrigation water	Ministry of
			efficiency, organic fertilizer	Environment, Ministry
			use	of Public Works
Energy &	0,038	0,056	Use of biofuels, engines with	Ministry of
Transportation			higher fuel efficiency	Transportation, Ministry
		standards, improving TDM,	of Energy and Mineral	
			quality of public	Resources, Ministry of
			transportation and roads,	Public Works, Ministry
			demand side management,	of Environment
		energy efficiency,		
		development of renewable		
			energy, etc.	
<b>Industry</b> 0,001 0,0	0,0005	Energy efficiency, use of	Ministry of Agriculture,	
			renewable energy, etc.	Ministry of Environment
	0,046	0,076	Landfill development, 3R	Ministry of Public
Wastes	waste management, and	Works, Ministry of		
			integrated wastewater	Environment
			management in urban areas	
	0,767	1,1689		
			Sumber: (BAPPENAS 2019)	

Utilization of Meso-scale Weather Models in Urban Development Policy and Planning: A Review	
Latue, Manakane, and Rakuasa	

Sumber: (BAPPENAS, 2019)

Efforts to reduce GHG emissions in urban areas can be done by planning and structuring an ideal city through the concept of green planning. Green Planning is the realization of spatial planning and urban design based on the environment. In the preparation of spatial plans and urban design, it must be in accordance with applicable laws and regulations and implemented continuously and synergistically between planning, utilization and control of spatial utilization. Efforts to raise public awareness and realize the sustainability of urban life, among others, can be done in the form of the realization of the Green City (Greencity).

An overview of climate projections and urban planning can be done by utilizing models. Along with the development of technology, urban modeling can no longer only be done by developed countries. Urban modeling can be done by utilizing open source software. The advantages of open source models are: flexible, lightweight and free of charge. One of the models that can be used is Weather Research and Forecasting (WRF). This model is very commonly used in Indonesia, especially in the field of meteorology. The Meteorology, Climatology and Geophysics Agency (BMKG) has used the WRF model for its daily operations in predicting the weather. However,

this model is not only capable of predicting weather. But it can also be used to predict urban effects on atmospheric conditions, so that it can be utilized for urban development planning by considering climate factors. In this research, we will further study the utilization of the WRF model in the field of urban development planning, especially in Indonesia.

### METHOD

This research was conducted using a qualitative method by collecting various references on urban modeling for urban development planning. Research such as that conducted by Papangelis et al., (2012) utilized the Weather Research and Forecasting (WRF) model for "green" urban planning in Athens, Greece. The study used WRF version 3.1.1. WRF is a meso-scale numerical model used for weather condition prediction and atmospheric simulation by integrating Advanced Research (ARW) dynamic modeling (Skamarock et al., 2019). The study of WRF modeling for the purposes of planning and simulating atmospheric conditions in urban areas has experienced an increasing trend in the last 10 years (Kwok & Ng, 2021). The WRF model is generally widely used in developing countries due to its open source nature, making it easy to obtain.

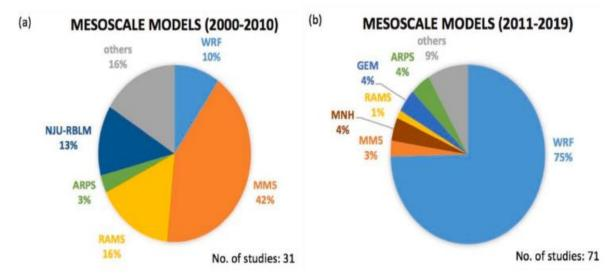


Figure 2. Statistics on the use of the meso-scale atmospheric model during the years (a) 2000-2010 and (b) 2011-219 Source: (Kwok & Ng, 2021)

The discussion in this study is limited to the utilization of the WRF meso-scale model in the study of the influence of urban areas on atmospheric conditions and also in the field of urban development planning, especially in Indonesia.

# **RESULT AND DISCUSSION**

Understanding the impacts of urban areas on atmospheric processes is important in finding a scientific basis for addressing climate change issues in urban areas. Results from urban studies can also be used to design urban development plans and inform government policies (Hidalgo et al., 2019; Hehanussa et al., 2023). Simulations conducted in the city of Athens, Greece showed that an urban park of 8 m2 built in an industrial/commercial area can reduce temperatures by > 50C

at night. The park in this urban area can form a "cold pool" at night that blows cold air throughout the city at night in a range almost equal to the area of the park.

Another study in Singapore produced mitigation scenarios to reduce the impact of urban heat islands (UHI) in tropical city areas. The results of the study show the importance of reducing building density in the Singapore urban area. As well as to be able to reduce the air temperature by 1.3oC on the surface, a cool roof design is used. Cool roof refers to roof designs in urban areas with high surface reflectance. This roof absorbs less incoming radiation. This method can reduce the temperature inside the building thereby reducing the use of cooling energy such as air conditioning (Mughal et al., 2020). The results of the synthesis previously carried out by Kwok & Ng, (2021), show that most of the discussion topics for urban area modeling studies are related to UHI. The rest is Land Cover (LC), Urban Surface Energy Balance, Urban Planning, Air Quality, Rain, Heat Stress, Energy Consumption and others.

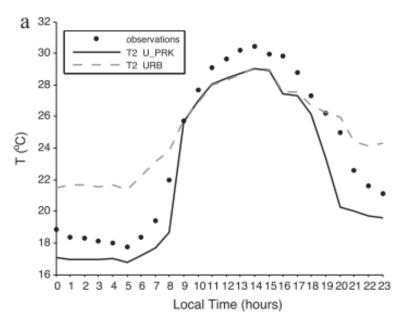


Figure 3. Comparison of daily air temperature variations observed (observation); without scenario (URB) and with park scenario (U\_PRK). Source: (Papangelis et al., 2012)

The utilization of the WRF model to assess the impact of urban areas in Indonesia is still limited. In general, WRF is used to determine the impact of the Urban Heat Island (UHI) effect in urban areas. However, existing studies are still limited to simulating atmospheric conditions, not yet providing recommendations for urban design and regional development planning (Blackstone et al., 2017; Bonnett & Birchall, 2023; Harbin & Larsen, 2017; Lamberg, 2021). Most studies are also still focused on the capital city of Jakarta (Fatkhuroyan et al., 2019; Hastuti & Paski, 2019). The effect of UHI on rainfall in Makassar city has been conducted by Sari & Atsidiqi (2020). Research involving climate change scenarios using the WRF model in the Indonesian region was recently conducted by (Darmanto et al., 2019). The research was conducted in the Jakarta area using the WRF model couple with the Single Layer Urban Climate Model (SLUCM) model. The rest, urban area studies are generally carried out using observational data or weather observations.

# CONCLUSION

Policy and Planning Regional development by utilizing the results of WRF numerical weather model simulations has now been carried out in many countries. Model simulation results can be used as recommendation material for the government in determining urban design and determining urban planning policies. However, from the results of the literature review, the utilization of the WRF model in Indonesia is currently still limited to studies. It is expected that in the future, the use of numerical models will be increasingly carried out and utilized in urban planning even to the design of regional development policies in Indonesia.

#### REFERENCE

- BAPPENAS. (2019). RENCANA PEMBANGUNAN JANGKA MENENGAH NASIONAL 2020-2024. Kementerian Perencanaan Pembangunan Nasional.
- Darmanto, N. S., Varquez, A. C. G., Kawano, N., & Kanda, M. (2019). Future urban climate projection in a tropical megacity based on global climate change and local urbanization scenarios. *Urban Climate*, *29*, 100482. https://doi.org/10.1016/j.uclim.2019.100482
- Fatkhuroyan, F., Ivanda Paski, J., Yunita, R., Wati, T., & Makmur, E. (2019). Evaluation of the WRF applied on urban heat islands coupled to Noah-MP land surface models over Jakarta. In T. D. Pham, K. D. Kanniah, K. Arai, G. J. P. Perez, Y. Setiawan, L. B. Prasetyo, & Y. Murayama (Eds.), *Sixth International Symposium on LAPAN-IPB Satellite* (p. 142). SPIE. https://doi.org/10.1117/12.2542744
- Hastuti, M. I., & Paski, J. I. A. (2019). Assimilation of Weather Radar Data Using WRF 3DVar Modelling for Rainfall Prediction. *IOP Conference Series: Earth and Environmental Science*, 303(1), 012047. https://doi.org/10.1088/1755-1315/303/1/012047
- Hehanussa, F. S., Sumunar, D. R. S., & Rakuasa, H. (2023). Pemanfaatan Geogle Earth Engine Untuk Identifikasi Perubahan Suhu Permukaan Daratan Kabupaten Buru Selatan Berbasis Cloud Computing. *Gudang Jurnal Multidisiplin Ilmu*, 1(1), 37–45.
- Hidalgo, J., Lemonsu, A., & Masson, V. (2019). Between progress and obstacles in urban climate interdisciplinary studies and knowledge transfer to society. *Annals of the New York Academy of Sciences*, 1436(1), 5–18. https://doi.org/10.1111/nyas.13986
- Irawan, A. M., Marfai, M. A., Munawar, Nugraheni, I. R., Gustono, S. T., Rejeki, H. A., Widodo, A., Mahmudiah, R. R., & Faridatunnisa, M. (2021). Comparison between averaged and localised subsidence measurements for coastal floods projection in 2050 Semarang, Indonesia. Urban Climate, 35, 100760. https://doi.org/10.1016/j.uclim.2020.100760
- KC, S., Shrestha, S., Ninsawat, S., & Chonwattana, S. (2021). Predicting flood events in Kathmandu Metropolitan City under climate change and urbanisation. *Journal of Environmental Management*, 281, 111894. https://doi.org/10.1016/j.jenvman.2020.111894
- Kim, G., Lee, J., Lee, M.-I., & Kim, D. (2021). Impacts of urbanization on atmospheric circulation and aerosol transport in a coastal environment simulated by the WRF-Chem coupled with urban canopy model. *Atmospheric Environment*, 249, 118253. https://doi.org/10.1016/j.atmosenv.2021.118253
- Kwok, Y. T., & Ng, E. Y. Y. (2021). Trends, topics, and lessons learnt from real case studies using mesoscale atmospheric models for urban climate applications in 2000–2019. Urban Climate, 36, 100785. https://doi.org/10.1016/j.uclim.2021.100785

- Legionosuko, T., Madjid, M. A., Asmoro, N., & Samudro, E. G. (2019). Posisi dan Strategi Indonesia dalam Menghadapi Perubahan Iklim guna Mendukung Ketahanan Nasional. *Jurnal Ketahanan Nasional*, 25(3), 295. https://doi.org/10.22146/jkn.50907
- Luo, P., Kang, S., Apip, Zhou, M., Lyu, J., Aisyah, S., Binaya, M., Regmi, R. K., & Nover, D. (2019). Water quality trend assessment in Jakarta: A rapidly growing Asian megacity. *PLOS ONE*, 14(7), e0219009. https://doi.org/10.1371/journal.pone.0219009
- Mughal, M. O., Li, X.-X., & Norford, L. K. (2020). Urban heat island mitigation in Singapore: Evaluation using WRF/multilayer urban canopy model and local climate zones. Urban Climate, 34, 100714. https://doi.org/10.1016/j.uclim.2020.100714
- Papangelis, G., Tombrou, M., Dandou, A., & Kontos, T. (2012). An urban "green planning" approach utilizing the Weather Research and Forecasting (WRF) modeling system. A case study of Athens, Greece. *Landscape and Urban Planning*, 105(1–2), 174–183. https://doi.org/10.1016/j.landurbplan.2011.12.014
- Philia, C. L., & Rakuasa, H. (2023). Analysis of Surface Temperature in Buru District Using Cloud Computing on Google Earth Engine: Analisis Suhu Permukaan Di Kabupaten Buru Menggunakan Cloud Computing Pada Google Earth Engine. *Journal of Multidisciplinary Science*, 2(3), 133–144. https://doi.org/https://doi.org/10.58330/prevenire.v2i3.195
- Rakuasa, H., Sihasale , D. A., & Latue, P. C. (2023). Spatial pattern of changes in land surface temperature of seram island based on google earth engine cloud computing. *International Journal of Basic and Applied Science*, 12(1), 1–9. https://doi.org/https://doi.org/10.35335/ijobas.v12i1.172
- Rakuasa, H., & Pertuack, S. (2023). Pola Perubahan Suhu Permukaan Daratan di Kecamatan Ternate Tengah, Kota Ternate Tahun 2013 dan 2023 Menggunakan Google Earth Engine. *Sudo Jurnal Teknik Informatika*, 2(2), 78–85. https://doi.org/10.56211/sudo.v2i2.271
- Skamarock, William C., Joseph B. Klemp, Jimy Dudhia, David O. Gill, Zhiquan Liu, Judith Berner,W. W. et al. (2019). *A description of the advanced research WRF version 4*. NCAR technical note.
- Blackstone, E. A., Hakim, S., & Meehan, B. (2017). A regional, market oriented governance for disaster management: A new planning approach. *Evaluation and Program Planning*, 64, 57–68. https://doi.org/10.1016/j.evalprogplan.2017.05.014
- Bonnett, N. L., & Birchall, S. J. (2023). The influence of regional strategic policy on municipal climate adaptation planning. *Regional Studies*, *57*(1), 141–152. https://doi.org/10.1080/00343404.2022.2049224
- Colavitti, A. M., & Serra, S. (2021). Regional landscape planning and local planning. Insights from the Italian context. *Journal of Settlements and Spatial Planning*, 2021 (Special Issue 7), 81– 91. https://doi.org/10.24193/JSSPSI.2021.7.07
- Granberg, M., Bosomworth, K., Moloney, S., Kristianssen, A.-C., & Fünfgeld, H. (2019). Regional-scale governance and planning support transformative adaptation: A study of two places. *Sustainability (Switzerland)*, 11(24). https://doi.org/10.3390/su11246978
- Harbin, L. A., & Larsen, K. E. (2017). Communitarian regionalism in India: how lessons from the New Deal Greenbelt Town programme translated to postwar India. *Planning Perspectives*, 32(2), 225–247. https://doi.org/10.1080/02665433.2016.1241155
- Lamberg, E. (2021). Development cooperation and national planning: analysing Finnish complicity in postcolonial Tanzania's decentralization reform and regional development. *Planning Perspectives*, 36(4), 689–717. https://doi.org/10.1080/02665433.2020.1851292

Mell, I. (2020). What Future for Green Infrastructure Planning? Evaluating the Changing Environment for Green Infrastructure Planning Following the Revocation of Regional Planning Policy in England. *Planning Practice and Research*, 35(1), 18–50. https://doi.org/10.1080/02697459.2020.1714271